#### Application Ref: NP/12/0120

Application Type Full

Grid Ref: SN12030403 Applicant Mr P Odley

**Agent** Mr Charles Hopkinson, Gramham H. Evans

**Proposal** Change of use from horticultural uses to commercial

vehicle parking and storage compound, location of container used as builders store & construction of internal hedgebanks to south-west & north-west

boundaries

**Site Location** Land adjoining Bethesda Manse, Narberth Road,

Saundersfoot, Pembrokeshire, SA69 9DS

Case Officer Liam Jones

## **Summary**

This is a re-submission of a planning application refused following the Development Management Committee on 25 January 2012 (NP/11/425). The application has been directed to this Committee as it has been called in by a member of the Authority. Furthermore the officer's recommendation is contrary to the view expressed by Saundersfoot Community Council.

The application remains the same in that it proposes the change of use of land adjoining Bethesda Manse into a commercial vehicle parking and storage compound, however, the applicant has also included some detail of a proposed hedge to be planted along the bunds at the front and side of the site.

Permission was refused by the Authority previously as it was considered that the site lies in an unsuitable location for the proposed use given its location outside a defined Centre boundary. Furthermore it was considered that the use will impact to an unacceptable degree on the surrounding landscape of the National Park. Whilst the hedgerow landscaping proposed as part of the application would help partly with visual amenity and shield some views into the site, it would not displace all views or override the principle form of this development in the location proposed.

## **Consultee Response**

Saundersfoot Community Council: Supporting

**PCC - Transportation & Environment**: Conditional Consent

#### **Public Response**

The application was advertised by a site notice displayed adjoining the site and letters were also forwarded to those occupiers surrounding the site including Bethesda Manse, Bethesda Church, 1 Bethesda Cottages, 2

Bethesda Cottages, The Leys, Oaktree cottage, Newpark Farm and Newpark Farm Shop.

3 No. letters of objection have been received from the residents of Newpark and Oaktree Cottage. The issues raised are as follows:

- Does not understand the difference between this and the previous application
- Hopes the park will not allow this commercial development in such a location believing that there are suitable locations for both in and out of season storage of commercial vehicles without resorting to taking greenbelt from the National Park area
- Builders storage would seem to be totally out of context with the area and potentially impossible to safely condition
- Very busy main road and a dangerous corner

## **Policies considered**

LDP Policy 01 - National Park Purposes and Duty

LDP Policy 07 - Countryside

LDP Policy 08 - Special Qualities

LDP Policy 11 - Protection of Biodiversity

LDP Policy 15 - Conservation of the Pembrokeshire Coast National Park

LDP Policy 29 - Sustainable Design

LDP Policy 30 - Amenity

LDP Policy 31 - Minimising Waste

LDP Policy 32 - Surface Water Drainage

LDP Policy 42 - Employment Sites and Live/Work Units

LDP Policy 53 - Impacts on traffic

PPW4 Chapter 04 - Planning for Sustainability

PPW4 Chapter 05 - Conserving and Improving Natural Heritage and the Coast

PPW4 Chapter 07 - Supporting the Economy

PPW4 Chapter 08 - Transport

SPG03 - Sustainable Design

TAN 05 - Nature Conservation and Planning

TAN 06 - Planning for Sustainable Rural Communities

TAN 11 - Noise

TAN 12 - Design

TAN 18 - Transport

#### Officer's Appraisal

## Background

The application site relates to a parcel of land adjoining the 'Manse' in Bethesda. The site lies immediately adjacent to the A478, is located to the south west of Saundersfoot and lies on the boundary of the National Park.

Planning permission was refused by the Authority on 26<sup>th</sup> January 2012. Following the decision the applicant has resubmitted the same scheme although also proposes additional planting.

#### **History**

NP/11/425 – Land Adjoining Bethesda Manse, Narberth Road, Saundersfoot – Change of use from horticultural uses to commercial vehicle parking & storage compound, location of container used as builders store & construction of bunds to south-west & north-west boundaries – Refused – 26 January 2012

### **Current proposal**

The application proposes a change of use of the land into a commercial vehicle parking base and storage compound. Plans show the provision of bunds around the site perimeter as well as a proposed storage container to be located to the rear of the site. The proposed container measures 6m in length by 2.4m in width with a box like appearance upto a height of 2.5m.

The application indicates that the site would be used for the storage of mobile catering trailers in connection with the applicant's series of businesses in the Saundersfoot area. Furthermore the storage compound would provide space for the applicant's brother a builder residing within Tenby.

Details supplied indicate it is intended to site 5 No. commercial trailers, up to 3 No. vans as well as a storage container as shown on the plans.

The only difference to the application refused (NP/11/425) is the inclusion of hedge landscaping onto the bunds labelled A and B. The application form indicates the bunds would be planted with beech/holly and quickthorn/hazel. Plans show the hedgerow along bund A would rise to 2.17m and on bund B 1.37m above the height of the earth bunds.

The application has been supported with the following documentation:

- A Design and Access Statement
- Transport Statement
- Tree Survey

#### **Key Issues**

The main issues to consider in this application relate to the principle of the use in the proposed location, impact upon visual amenity and the special qualities of the national park as well as impact upon highway safety. It is also important to consider whether the amended scheme addresses the previous reasons for refusal as set out in the decision made on planning application NP/11/425.

## Site Context & Principle of development

The site relates to a near rectangular parcel of land which sits to the immediate north of the A478 a busy link road between Tenby and Kilgetty. Whilst there are properties in the near vicinity of the application site including a small cluster of dwellings, a chapel and farm shop the area known locally as 'Bethesda' does not lie within a Centre Boundary or indeed a Rural Boundary as designated within the Local Development Plan. The site is within countryside, with the nearest defined Centre at Saundersfoot located approximately 1km to the north east. In this respect the application falls to be considered under Policy 7 – Countryside of the Local Development Plan which deals with proposals for development outside identified Centres as well as Policy 42 – Employment Sites & Live/Work Units.

Policy 7 of the LDP explains that outside identified centres development will only be permitted in certain instances. These include the development being a) sensitive filling in of small gaps or minor extensions to isolated groups of dwellings is proposed, b) housing for essential farming or forestry needs, c) farm diversification, d) conversion of appropriate buildings to a range of uses, e) tourist attractions or recreational activity, f) the enhancement of community facilities, g) low impact development making a positive contribution or h) new farm buildings justified for agricultural purposes. The proposal does not provide an acceptable form of development under any of the criteria listed within Policy 7 particularly as it cannot be considered as an agricultural related development, a minor extension to a group of dwellings or a conversion opportunity.

Policy 42 considers employment sites and states that employment should be directed to identified Centres or buildings suitable for conversion. As mentioned above, this site is a considerable distance from the nearest Centre within the National Park and it would also result in the introduction of a new employment use in the countryside rather than the expansion of an existing use which the Policy looks to promote.

In view of the above it is considered that the development would provide an inappropriate extension into the countryside where development must continued to the strictly controlled (Planning Policy Wales, Edition 4 February 2011, Para. 4.6.8). Planning Policy Wales (2011) at paragraph 7.3.2 confirms that new employment sites are likely to be small and with the exception of farm diversification and agricultural development in which separate criteria apply, should generally be located within or adjacent to defined settlement

boundaries. The expansion of existing businesses within the open countryside should be supported provided there are no unacceptable impacts on local amenity. Given that the site is not located within or adjacent to a settlement boundary (Centre boundary within the LDP) and this is the introduction of a new employment storage use as opposed to the expansion of an existing use the proposal is considered to be contrary to the Policies of the Local Development Plan as well as National Planning Policy.

Notwithstanding the unacceptability of the site for the principle of the proposed use it is nonetheless important to consider its impact upon visual amenity and highway safety as well as consider whether there are any material considerations which would justify a departure from the Local and National Planning Policy.

## Character and Appearance

The site adjoins surrounding agricultural land as well as a residential dwelling, the Manse on its east boundary. A car park serving Bethesda Church is located to the rear of the Manse whilst there are other uses including a farm shop and touring caravan site to the south which lie outside the National Park boundary. The site at present is set back from the highway and lies on the fringe of the National Park boundary. From the roadside the land is considered to form a pleasing natural bufferzone between the highway and surrounding built developments to the south. It is understood from the Authority's enforcement investigation records that engineering works took place at this site in 2010 providing for earth bunds as well as the laying of hardcore material. These works have not received the benefit of planning permission although form part of this application.

Whilst the bunds which the plans show measure upto 1.2m along the frontage and 2m along the northern boundary would help screen some storage at the site these bunds and the new hedgerow now proposed to the front are unlikely to preclude all views of the parked and stored vehicles on an all year round basis.

The statutory duty of the National Park Authority is to conserve or enhance the natural beauty, wildlife and cultural heritage of the park which is set out in Policy 1 of the Local Development Plan. The proposed use will clearly neither conserve nor enhance upon the character of the land within the National Park. The development will introduce the parking of a number of vehicles and associated materials on a parcel of undeveloped land in the countryside. The use proposed fails to meet the aims of criteria a) to d) of Policy 15 in that the use will cause significant visual intrusion, will be insensitively sited within the landscape, be incompatible with its location and fail to harmonise with, or enhance the landform and landscape character of the National Park.

## Highway Safety

As part of the application the Authority has consulted with officers of Pembrokeshire County Council Highways Authority. A response received

suggests the recommendation of approval subject to conditions specifying that the use shall be for light goods vehicles only upto a maximum of 7.5 tonnes, adequate parking and turning facilities to be provided, surface material details and an access gate being located a minimum of 10m from the edge of the carriageway.

Whilst these comments are of note officers consider that the potential use of this site will impact upon highway safety to some extent particularly through the coming and going of large vehicles onto the main A478. The applicant anticipates 2 private car trips to the site each day and upto 10 commercial vehicles per day seasonally. Given the comments of the Highway Authority, however, it is considered that a refusal could not be justified solely on grounds of impact on highway safety.

#### Other Material Considerations

The submitted Design and Access Statement states that the applicant and his family run a series of businesses within the coastal village of Saundersfoot comprising of a sandwich bar/cafe, sweet shop, burger kiosk and ice cream kiosk together with running a mobile catering business. The submission identifies at present that the mobile catering trailers when not in use are parked on the driveway at the parent's property in the Whitlow estate of Saundersfoot. The applicant states that relocation of the commercial vehicles to the application site would not only benefit the residents of the Whitlow estate but would also assist in road safety as rather than having to take the trailers through the estate and village direct access is afforded onto the A478. Whilst this may be a personal benefit to the applicant and benefit the residents in the area the storage of commercial vehicles within the residential curtilage of a dwellinghouse may in itself have resulted in a material change of use of the land for which planning permission should have been sought. In this respect it is considered that the relocation of the activity is not sufficient to outweigh the direct conflict with both local and national planning policies which direct such storage uses to appropriate locations within Centre boundaries or existing employment sites.

As in the previous submission Saundersfoot Community Council has resolved to support the application on the grounds that it would alleviate parking problems of the vehicles on the Whitlow estate. For the same reason given above officers do not consider that this would override the harm identified in earlier paragraphs above.

#### Reasons for Refusal

Planning application NP/11/425 was refused on 26<sup>th</sup> January 2012 for the following reasons:

1. The site lies outside a centre boundary as defined within the Local Development Plan where development must continue to be strictly controlled and accordingly the proposed use of the land as a commercial parking and storage compound cannot be justified as being

an appropriate form of development in the Countryside. The development therefore fails to comply with the aims of Policy 7 (Countryside) as well as Policy 43 (Employment Sites and Live/Work Units) of the Pembrokeshire Coast National Park Adopted Local Development Plan (September 2010).

2. The proposed use of the land as a storage compound with associated vehicles and a storage container will adversely affect the sensitive environment and landscape value of the National Park together with its natural beauty, wildlife and cultural heritage which the Authority has a statutory duty to conserve and enhance which is contrary to Policy 1(National Park Purposes and Duty). The development proposed would introduce an unsustainable use which will be incompatible with its location and will cause a significant visual intrusion within the wider landscape on the boundary of the National Park and is therefore considered contrary to Policy 8 (Special Qualities) and Policy 15 (Conservation of the Pembrokeshire Coast National Park) of the Pembrokeshire Coast National Park Adopted Local Development Plan (September 2010).

As explained in earlier sections of this report the key objection to this development relates to the principle of the use. As such the amended application puts forward no overriding material considerations which would outweigh the Adopted Local Development Plan policies in this instance. As such the amended application fails to address reason 1.

In respect of reason 2, the applicant suggests that the planning committee or report made no mention to the fact that landscaping of the existing bund would take place. It can be noted that the plans submitted in the previous application made no reference to a new hedgerow although the Design and Access Statement stated "further planting to bunds as specified by the PCNPA". Although not part of the application proposal, when considering the scheme, officers had regard to whether additional landscaping could have been provided to result in a more acceptable development. In this instance whilst additional planting may help screen some of the site and its storage it would not prevent all views into the site. Furthermore the high bunded hedgerow would appear as an unusual feature in the landscape out of keeping with the adjoining field. As a result the amended application fails to address reason for refusal 2.

#### Conclusion

In conclusion, it is considered that the application is unacceptable in principle in that the site lies within an unsustainable countryside location that cannot be supported under the Policy framework of the Adopted Local Development Plan. Policies 7 and 42 direct employment related uses to appropriate locations within Centre boundaries and the site lies a considerable distance from the nearest Centre boundary. The use itself is also considered to be in conflict with Policies 8 and 15 in that the development will cause significant visual intrusion, will be insensitively sited within the landscape, be

incompatible with its location and fail to harmonise with, or enhance the landform and landscape character of the National Park.

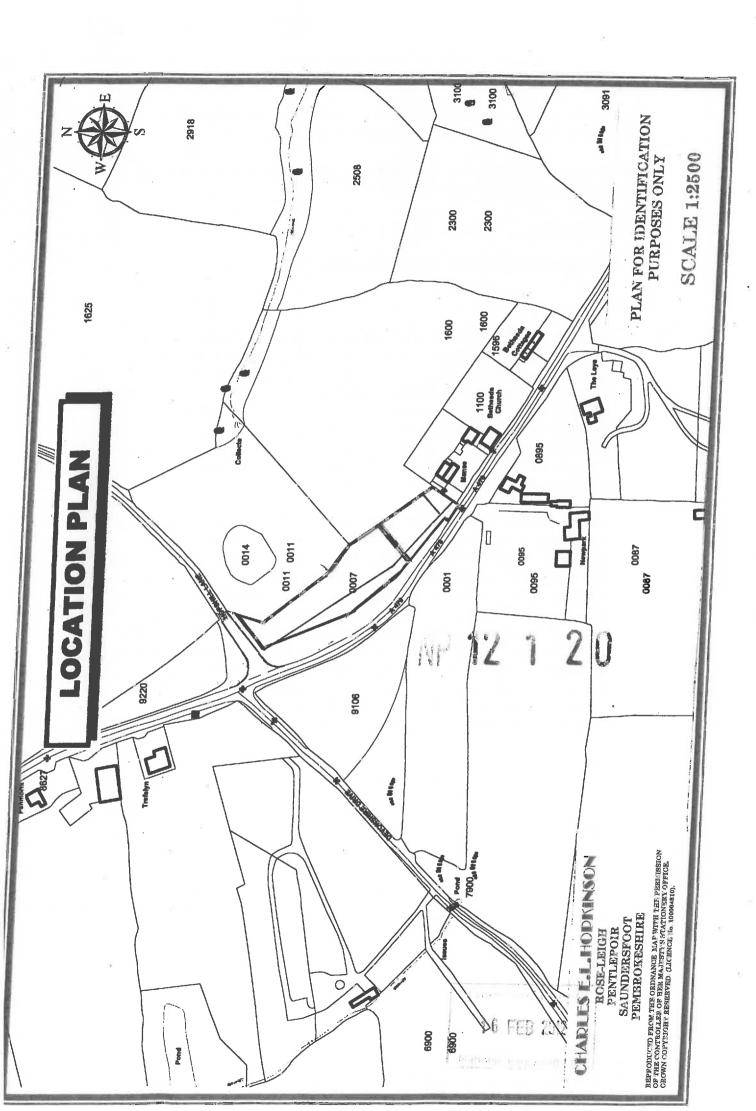
Whilst the incorporation of some additional planting may help shield some views into the site it will not preclude all views.

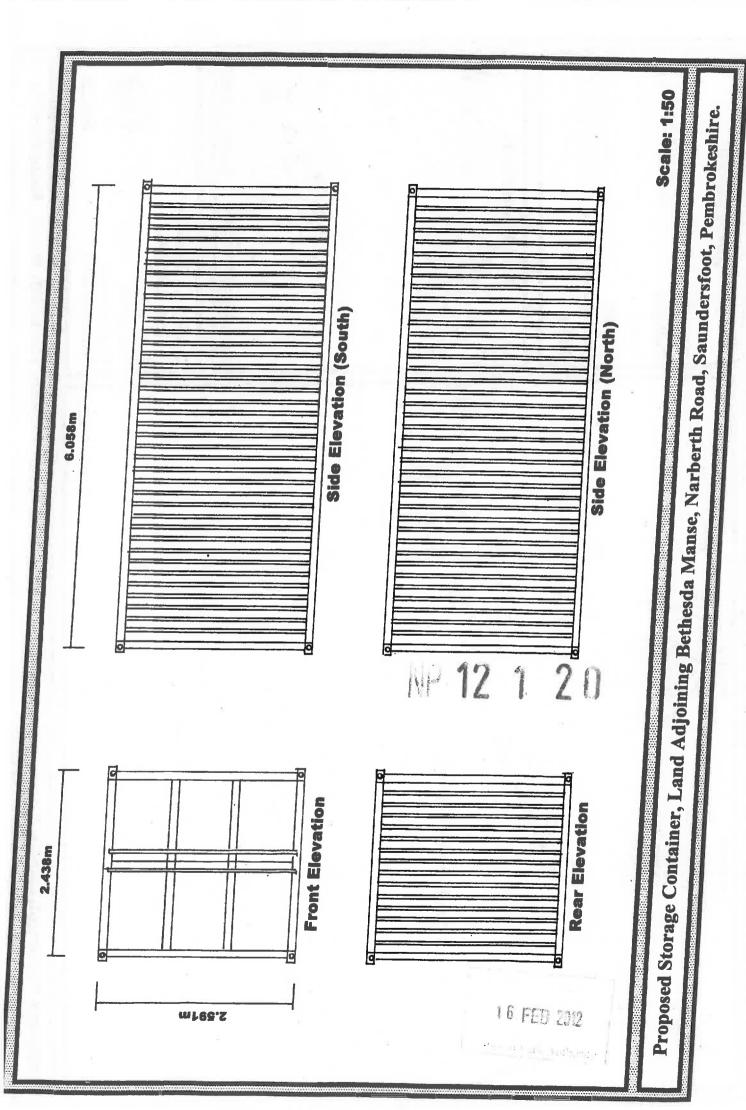
## Recommendation

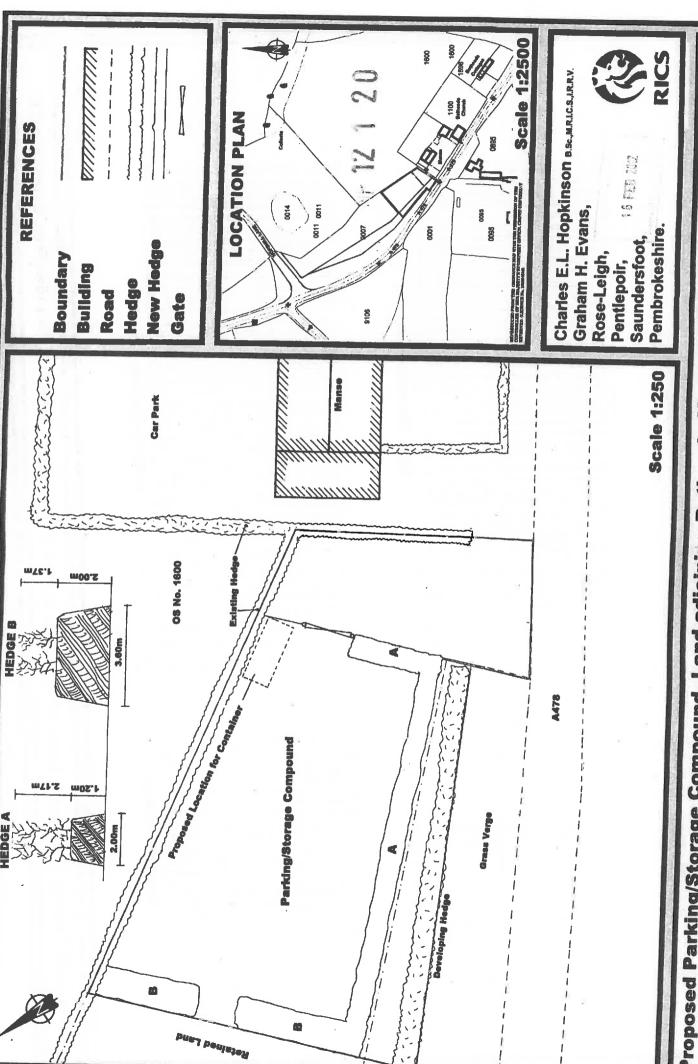
That the application be refused for the following reasons:

# Reasons

- 1. The site lies outside a centre boundary as defined within the Local Development Plan where development must continue to be strictly controlled and accordingly the proposed use of the land as a commercial parking and storage compound cannot be justified as being an appropriate form of development in the Countryside. The development therefore fails to comply with the aims of Policy 7 (Countryside) as well as Policy 43 (Employment Sites and Live/Work Units) of the Pembrokeshire Coast National Park Adopted Local Development Plan (September 2010).
- 2. The proposed use of the land as a storage compound with associated vehicles and a storage container will adversely affect the sensitive environment and landscape value of the National Park together with its natural beauty, wildlife and cultural heritage which the Authority has a statutory duty to conserve and enhance which is contrary to Policy 1(National Park Purposes and Duty). The development proposed would introduce an unsustainable use which will be incompatible with its location and will cause a significant visual intrusion within the wider landscape on the boundary of the National Park and is therefore considered contrary to Policy 15 (Conservation of the Pembrokeshire Coast National Park) of the Pembrokeshire Coast National Park Adopted Local Development Plan (September 2010).







Proposed Parking/Storage Compound, Land adjoining Bethesda Manse, Narberth Road, Saundersfoot